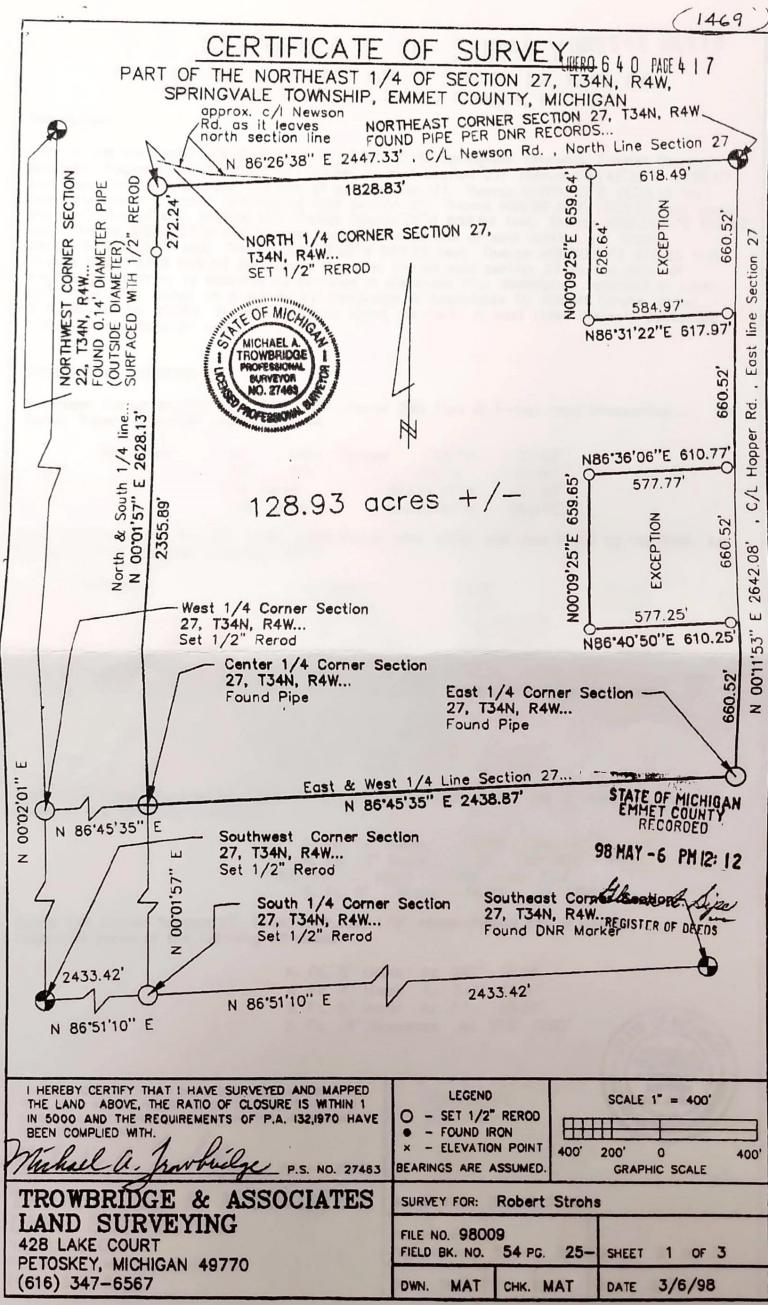
10/24/2000 14:14

616-3474767

TROWBRIDGE ASSOC



10/24/2000 14:14 616-3474767

TROWBRIDGE ASSOC

PAGE 05

CERTIFICATE OF SURVEY LIGERO 6 4 0 PAGE 4 18 PART OF THE NORTHEAST 1/4 OF SECTION 27, T34N, R4W, SPRINGVALE TOWNSHIP, EMMET COUNTY, MICHIGAN

Description:

-

Part of the Northeast 1/4 of section 27, T34N, R4W, Springvale Township, Emmet County, Michigan; Beginning at the East 1/4 corner of said section 27; Thence S86'45'35"W 2438.87 feet along the east & west 1/4 line of said section 27; Thence N00'01'57"E 2628.13 feet along the north & south 1/4 line of said section 27; Thence N86'26'38"E 1828.83 feet along the north line of said section 27; Thence S00'09'25"W 659.64 feet; Thence N86'31'22"E 617.97 feet; Thence S00'11'53"W 660.52 feet along the east line of said section 27; Thence S86'36'06"W 610.77 feet; Thence S00'09'25"W 659.65 feet; Thence N86'40'50"E 610.25 feet; Thence S00'11'53"W 660.52 feet along the east line of said section 27 to the point of beginning; Intending to describe by bearings & distances that description recorded at Liber 607, Page 952; Based on a survey by Trowbridge & Associates for Robert Strohs, dated 3/6/98, file no. 98009; Subject to roads along the north & east sides thereof; Containing 128.93 acres, more or less.

GOVERNMENT CORNERS:

Northeast Corner section 27, T34N, R4W....Found DNR Pipe © 4-way road intersection... See Corner Record © corner code key 23-4

Witnesses:	16"	White	Spruce	S47*W	37.62
	20"	Elm		N42'W	42.90'
	1/2" rerod	S83'24'24"W S03'02'33"W		621.50'	
	1/2" rerod			663.45'	

East 1/4 Corner Section 27, T34N,. R4W...Found pipe, which was also found by the DNR...See Corner Record @ corner code key 26-8

Witnesses:	7" Mople	589°E	13.53'
	10" Maple	N35W	39.27'
	1/2" rerod	S86*45'35"W	33.00'
	1/2" rerod	N02'39'54"W	659.32°

Center 1/4 Corner section 27, T34N, R4W....Found Pipe © 4—way fence intersection; Placed 1/2" rerod inside pipe; Placed cap & nall © respective faces of following witnesses:

S. Fc. 6" Mople 32.57' Az. 278° W.Fc. 6" Mople 12.74' Az. 12° S.Fc. 10" Mople 36.89' Az. 127° W. Fc. 6" Mople 22.92' Az. 218°

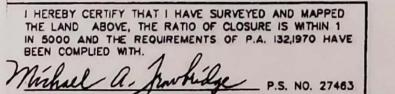
North 1/4 Corner Section 27, T34N, R4W....Set 1/2" rerod...Placed cap & nail @ respective faces of the following witnesses:

E. Fc. 14" Maple 8.75' Az. 17" N. Fc. 10" Maple 17.24' Az. 135" S.E. Fc. 10" Maple 11.68' Az. 232" S. Fc. 8" Maple 44.39' Az. 286"

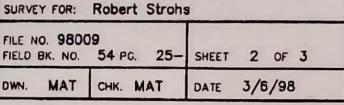
South 1/4 Corner Section 27, T34N, R4W...Set 1/2" rerod...Placed cap & nail @ respective faces of the following witnesses:

N. Fc. 8" Maple Az. 242* 19.24' W. Fc. 4" Maple Az. 347* 16.87' S. Fc. 8" Maple Az. 67* 25.50' E. Fc. 8" Basswood Az. 170* 9.95'





TROWBRIDGE & ASSOCIATES	SURV
LAND SURVEYING	FILE N
PETOSKEY, MICHIGAN 49770 (616) 347-6567	DWN.



10/24/2000 14:14 616-3474767

-

CERTIFICATE OF SURVEY LIDERO 6 4 0 PADE 4 1 9 PART OF THE NORTHEAST 1/4 OF SECTION 27, T34N, R4W, SPRINGVALE TOWNSHIP, EMMET COUNTY, MICHIGAN

Government Corners continued.....

Southwest Corner Section 27, T34N, R4W Set 1/2" Rerod

Placed cap & nail in the respective faces of the following witnesses:

E. Fc. Tripple 20" Ash 37.94' Az. 136° E. Fc. Fence Post (south gate post) 31.67' Az. 167° S.W. Fc. 20" Basswood 44.38' Az. 310° N. Fc. 24" Maple 39.68' Az. 229°

West 1/4 Corner Section 27, T34N, R4W Set 1/2" Rerod

Placed cap & noil in the respective faces of the following witnesses:

W. Fc. 24" Ash 15.13' Az. 21* S.W. Fc. 4" Maple 6.57' Az. 133* N. Fc. 14" Basswood 7.28' Az. 232* N.E. Fc. 8" Maple 15.35' az. 306*

Northwest Corner Section 22, T34N, R4W...Found 0.14' (o.d.) pipe... Placed capped rerod inside...

Placed cap & nail in the respective faces of the following witnesses:

N.E. Fc. 10" Red Pine 28.12' Az. 335" N.W. Fc. 10" Red Pine 41.79' Az. 59" E. Fc. 6" Ash 28.94' Az. 136" N. Fc. 6" Ironwood 24.35' Az. 264"



I HEREBY CERTIFY THAT I HAVE SURVEYED AND MAPPED THE LAND ABOVE, THE RATIO OF CLOSURE IS WITHIN 1 IN 5000 AND THE REQUIREMENTS OF P.A. 132,1970 HAVE BEEN COMPLIED WITH. Michael a furbridge P.S. NO. 27463			
TROWBRIDGE & ASSOCIATES	SURVEY FOR: Robert Strohs		
LAND SURVEYING 428 LAKE COURT PETOSKEY, MICHIGAN 49770	FILE NO. 98009 FIELD BK. NO. 54 PG. 25- SHEET 3 OF 3		
(616) 347-6567	DWN. MAT CHK. MAT DATE 3/6/98		