

Compartment Review Presentation

Gwinn Forest Management Unit

Compartment 32223 Entry Year: 2026 Acreage: 797

County: Marquette

Management Area: Suomi Till and Outwash Plain

Stand Examiner: Jacob Siler

Legal Description:

T46N R29W. Sections 13 & 14.

Identified Planning Goals:

Diversify age/size classes amongst lowland stands.

Soil and topography:

Surface sediments consist of coarse-textured glacial till. The topography ranges from level swamps with islands of rock outcrop/highlands within, level wetland drainages and creek bottoms, to rolling or only slightly hilly upland terrain.

Ownership Patterns, Development, and Land Use in and Around the Compartment:

State ownership within this area is a scattered checkerboard arrangement. Corporate forest holdings surround state land along with some large blocks of private ownership as well. Development is very limited with a few seasonal hunting camps here and there. Production of forest products along with recreational activities such as hunting, trapping and snowmobiling make up the land uses in the compartment.

Unique Natural Features:

The large treed bog complex within Section 13 is very unique with numerous rock outcrop islands scattered throughout.

Archeological, Historical, and Cultural Features:

No Archeological, Historical, or Cultural Features known.

Special Management Designations or Considerations:

Stand 36 and 34 are designated as reviewable SCAs for potential old growth.

Watershed and Fisheries Considerations:

This compartment contains headwater reaches of the West Branch of the Middle Branch Escanaba River. The West Branch of the Middle Branch Escanaba River is a designated Type 1 trout stream less than 50-ft wide and has a predicted mean July temperature of 61.0 °F (cold stream). A 300-foot buffer is recommended for the West Branch of the Middle Branch Escanaba River in riparian areas susceptible to Aspen regeneration. For areas not susceptible to Aspen regeneration, a minimum 100-foot, plus 5 feet per 1% increase in slope, buffer is recommended to protect these areas in accordance with Best Management Practices.

Wildlife Habitat Considerations:

This compartment is found within the Soumi Till and Outwash Management Area, on a Disintegration Moraine in Southwestern Marquette County. The dominant Natural Communities are dry mesic northern forests, poor conifer swamps, and mesic northern forests. This management area offers opportunities to increase diversity and perhaps long-term oak sustainability through under planting white and red pine. Another priority is to maintain or increase wildlife corridors especially along riparian corridors. Wildlife management issues in the management area are mast (hard and soft); habitat fragmentation; mature forest conditions; mesic conifer; course woody debris; and retention or development of large living and dead standing trees (for cavities). This management area represents approximately ¼ of the oak resource on WUP state forest.

The following have been identified as featured species for the Soumi Till and Outwash Management Area: Blackburnian Warbler, Golden-winged Warbler, Kirtland's Warbler, Red Crossbill, Black-backed Woodpecker, Ruffed Grouse, American Marten, White-tailed Deer, Black Bear.

Mineral Resource and Development Concerns and/or Restrictions

Surface sediments consist of coarse-textured glacial till. The glacial drift thickness varies between 50 and 100 feet. The Precambrian Archean Granite/Gneiss subcrops below the glacial drift. This rock could be used as a building or dimension stone. Gravel pits are not located in the area, but potential may be good. The abandoned Republic iron mine is located to the west. This compartment has not been leased for metallic exploration recently. There is no economic oil and gas production in the UP.

Vehicle Access:

The only vehicle access that exists is a gated two track off of County Road FF that heads into the southwest part of the compartment.

Survey Needs:

No survey needs are required for this year of entry.

Recreational Facilities and Opportunities:

No developed recreational facilities exist within this compartment. Activities that do occur within this compartment include hunting, berry picking, hiking, fishing and trapping.

Fire Protection:

This compartment is included within the "581 Zone Dispatch" area which provides for a pre-planned dispatch of specified fire equipment from within the Gwinn and Crystal Falls Management Units. This dispatch is dependent on the severity of forecast burning conditions for the specified day. Areas of jack pine and red pine cover types with the encroachment of recreational seasonal dwellings have warranted this pre-planning. Mutual aide agreements with local township volunteer fire departments also provide critical fire suppression response, especially in the area of structure fire and/or protection, and evacuations. It is worth mentioning that the numerous islands within the treed bog complex have a fire history as evidenced by old lightning scars, charred stumps and the presence of paper birch.

Additional Compartment Information:

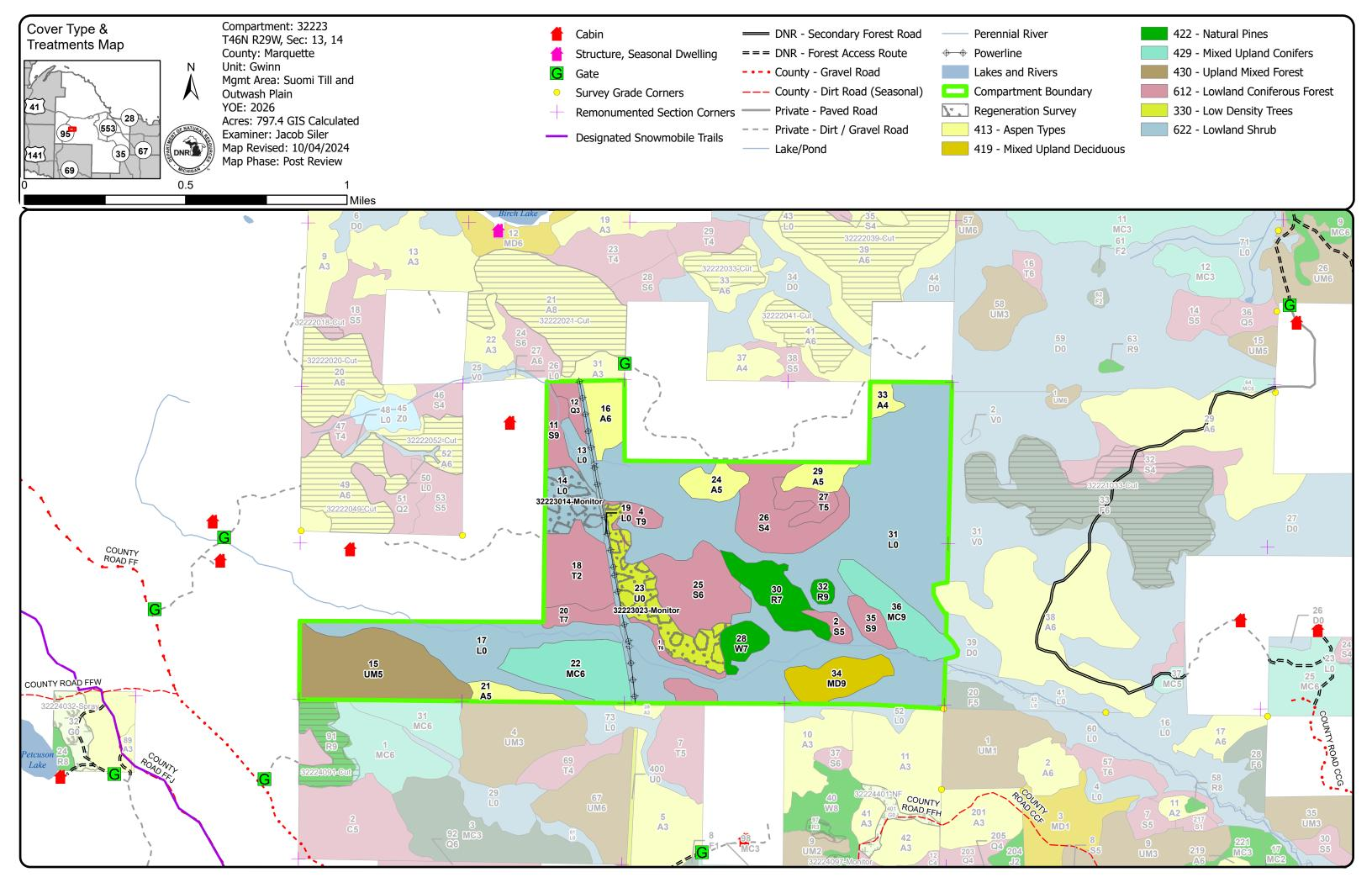
The following reports from the Inventory are attached:

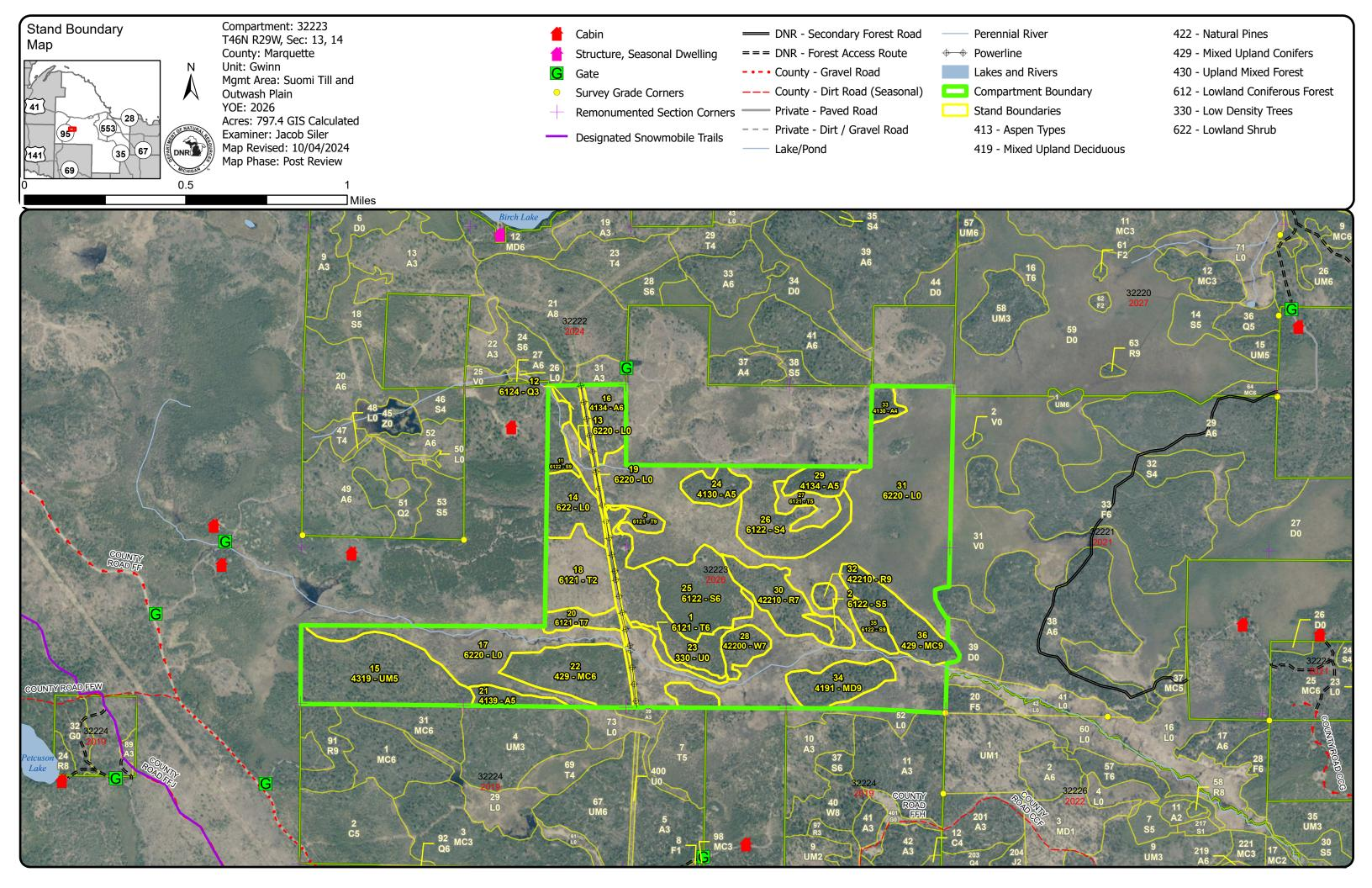
Total Acres by Cover Type and Age Class
Cover Type by Harvest Method
Proposed Treatments – No Limiting Factors
Proposed Treatments – With Limiting Factors
Stand Details (Forested and Nonforested)
Dedicated and Proposed Special Conservation Areas
Site Condition Details

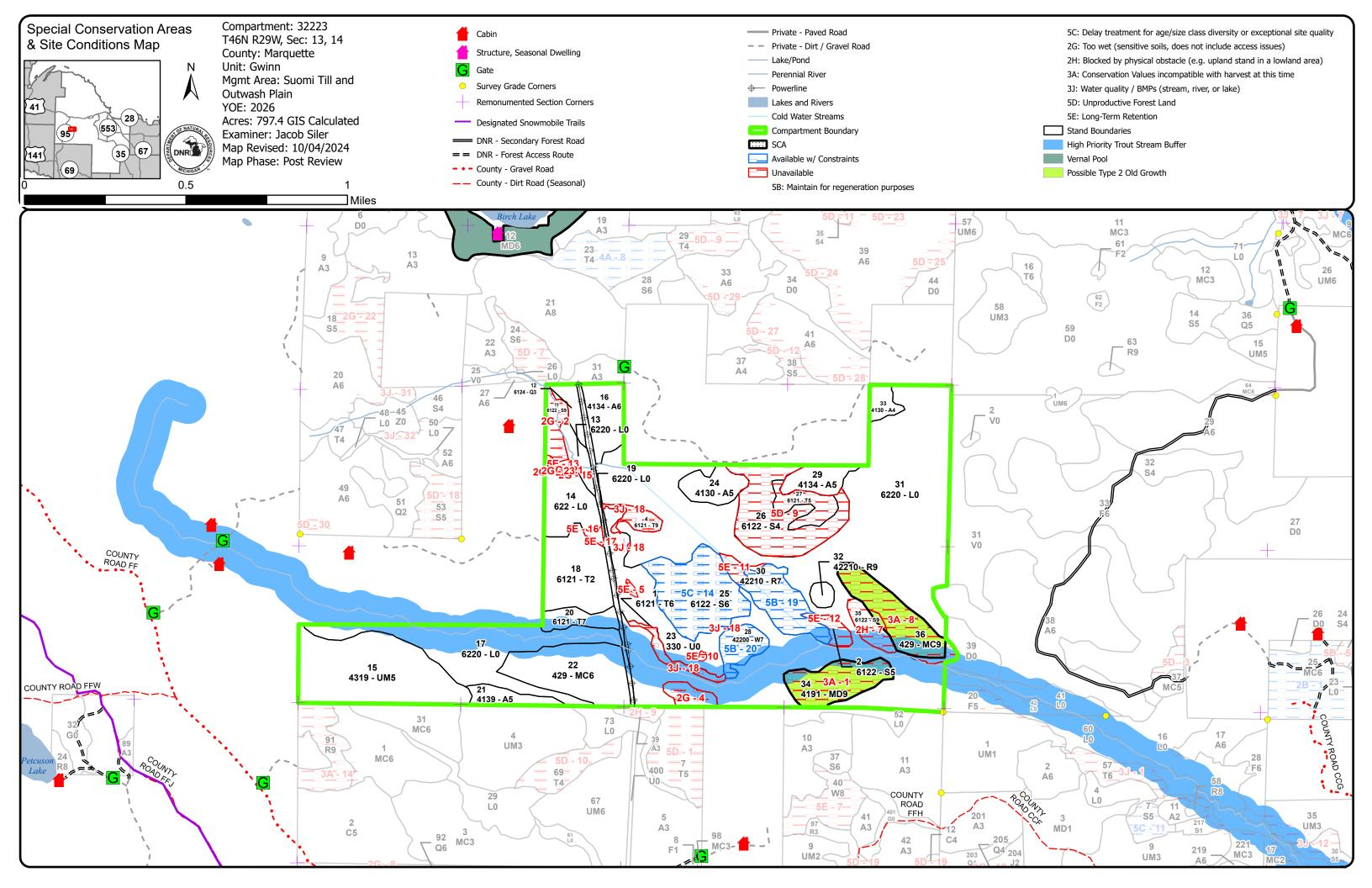
The following information is displayed, where pertinent, on the attached compartment maps:

Base feature information, stand boundaries, cover types, and numbers Proposed treatments
Site condition boundaries

Details on the road access system







Gwinn Mgt. Unit
Jacob Siler: Examiner



Age Class

| | ¥oc | ko k | \$ \ \ | | | 3 / \$ | | 3/8 | | | | | /a, | | & /s | | | \$ | No. No. | _ |
|------------------------|-----|------|--------|----|----|--------|---|-----|---|----|----|----|-----|----|------|---|---|----|---------|---|
| Aspen | 0 | 0 | 0 | 0 | 23 | 26 | 0 | 0 | 0 | 0 | 0 | 0 | 0 | 0 | 0 | 0 | 0 | 0 | 49 | |
| Low-Density Trees | 33 | 0 | 0 | 0 | 0 | 0 | 0 | 0 | 0 | 0 | 0 | 0 | 0 | 0 | 0 | 0 | 0 | 0 | 32 | |
| Lowland Conifers | 0 | 0 | 0 | 0 | 6 | 0 | 0 | 0 | 0 | 0 | 0 | 0 | 0 | 0 | 0 | 0 | 0 | 0 | 6 | |
| Lowland Shrub | 371 | 0 | 0 | 0 | 0 | 0 | 0 | 0 | 0 | 0 | 0 | 0 | 0 | 0 | 0 | 0 | 0 | 0 | 371 | |
| Lowland Spruce/Fir | 0 | 0 | 0 | 0 | 0 | 0 | 0 | 0 | 0 | 0 | 86 | 10 | 0 | 0 | 0 | 0 | 0 | 0 | 95 | |
| Mixed Upland Deciduous | 0 | 0 | 0 | 0 | 0 | 0 | 0 | 0 | 0 | 0 | 0 | 21 | 0 | 0 | 0 | 0 | 0 | 0 | 21 | |
| Red Pine | 0 | 0 | 0 | 0 | 0 | 0 | 0 | 0 | 0 | 0 | 3 | 0 | 0 | 23 | 0 | 0 | 0 | 0 | 26 | |
| Tamarack | 0 | 0 | 30 | 0 | 0 | 0 | 0 | 0 | 0 | 16 | 8 | 10 | 0 | 0 | 0 | 0 | 0 | 0 | 64 | |
| Upland Conifers | 0 | 0 | 0 | 0 | 36 | 0 | 0 | 0 | 0 | 0 | 0 | 0 | 0 | 25 | 0 | 0 | 0 | 0 | 61 | |
| Upland Mixed Forest | 0 | 0 | 0 | 61 | 0 | 0 | 0 | 0 | 0 | 0 | 0 | 0 | 0 | 0 | 0 | 0 | 0 | 0 | 61 | |
| White Pine | 0 | 0 | 0 | 0 | 0 | 0 | 0 | 0 | 0 | 0 | 0 | 0 | 0 | 10 | 0 | 0 | 0 | 0 | 10 | |
| Total | 404 | 0 | 30 | 61 | 65 | 26 | 0 | 0 | 0 | 16 | 97 | 41 | 0 | 58 | 0 | 0 | 0 | 0 | 796 | |



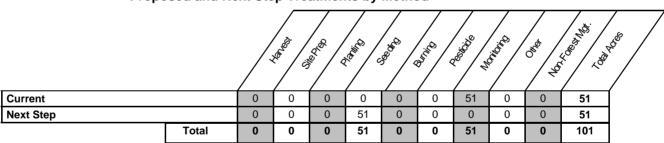
Report 2 – Treatment Summary

Gwinn Mgt. Unit

Compartment 223 Year of Entry: 2026 **Acres of Harvest Total Compartment Acres: 797**

> Commercial Harvest -Harvests with Site Condition - 0 Next Step Harvest - 0 Habitat Cut - 0

Proposed and Next Step Treatments by Method



Treatment

Type

Treatment

Method

S t а n

d

Cover Type Age Habitat

Structure

Cut

Approved Treatments:

Treatment

Name

14 32223014-18.1 622 - Lowland Shrub Nonstocked Monitoring Natural Regen 6129 - Mixed Even-Aged No Monitor (Re-Inventory) Coniferous

Lowland Forest

Objective

Prescription Monitor to see how natural regeneration is doing within the stand. If natural regen is not sufficient machine seed via a snowmobile.

BA

Range

Specs:

Next Step Seeding, Machine Seed

Treatments:

Acceptable Spruce, fir, birch, and tamarack.

Acres

Stand

CoverType

Size

Density

Stand

Age

Regen:

Other Comment:

Site Condition:

Proposed Start Date: 10/1 /2035

Natural Regen 23 32223023-32.5 330 - Low-Density Nonstocked Immatu Monitoring 6128 - Lowland Even-Aged No Monitor (Re-Inventory) Coniferous, re Mixed Deciduous

Prescription Monitor to see how natural regeneration is doing within the stand. If natural regen is not sufficient machine seed via a snowmobile.

Specs:

Next Step Seeding, Machine Seed

Treatments:

Acceptable Spruce, fir, birch, and tamarack.

Regen:

Other Comment:

Site Condition:

Proposed Start Date: 10/1 /2035

Total Treatment 50.6 Acreage Proposed:

Gwinn Mgt. Unit

Compartment: 223
Year of Entry: 2026



Jacob Siler: Examiner

| T-4-1 | A | A A : 1 | A | | | | _ | | | | | |
|-------|-----------|----------------|---------------|------------------------|--------|---------|-------|--------|----|----|----|----|
| Total | Acres | Acres Avail | Acres | | Domina | nt Site | e Con | dition | S | | | |
| Acres | Available | With Condition | Not Available | | 5B | 5C | 2G | 2H | 3A | 3J | 5D | 5E |
| 50 | 50 | 0 | 0 | Aspen | | | | | | | 0 | |
| 32 | 31 | 0 | 1 | Low-Density Trees | | | | | | 0 | | 1 |
| 6 | 6 | 0 | 0 | Lowland Conifers | | | | | | | | |
| 372 | 371 | 0 | 1 | Lowland Shrub | | | | 0 | 0 | | 0 | 1 |
| 95 | 0 | 37 | 58 | Lowland Spruce/Fir | | 37 | 8 | 8 | 0 | | 36 | 7 |
| 21 | 0 | 0 | 21 | Mixed Upland Deciduous | | | | | 21 | | | |
| 26 | 3 | 19 | 3 | Red Pine | 19 | | | | | | | 3 |
| 64 | 38 | 0 | 25 | Tamarack | | | 6 | | | 10 | 10 | |
| 61 | 36 | 0 | 25 | Upland Conifers | | | | 0 | 25 | | | |
| 61 | 61 | 0 | 0 | Upland Mixed Forest | | | | | | | | |
| 10 | 0 | 10 | 0 | White Pine | 10 | | | | | | | |
| 798 | 596 | 66 | 136 | Total Forested Acres | 29 | 37 | 14 | 8 | 46 | 10 | 46 | 12 |
| | 75% | 8% | 17% | Relative Percent | | | | | | | | |

^{*}Due to limitations in the current Site Conditions Analysis tool, all nonforested acres are considered available. Future development will enable analysis of nonforested types.

| 1 Unavailable 3A: Conservation Values incompatible with harvest at this time Comments: Type 1 old growth. Reviewable SCA. 2 Unavailable 2G: Too wet (sensitive soils, does not include 8 3J: Water quality / BMPs (stream, river, or lake) Unspecified Unspecifi | Unspecified | l lange a sifi a al | | on Acres Other Site Condition | | ite Dominant Site Io. Cond Availability Dominant Site Conditio | |
|--|-------------|---------------------|-------------|-------------------------------|---|---|-------------|
| Type 1 old growth. Reviewable SCA. 2 Unavailable 2G: Too wet (sensitive soils, does not include 8 3J: Water quality / BMPs Unspecified Unspecified (stream, river, or lake) | | Unspecified | Unspecified | Unspecified | | incompatible with harves | |
| soils, does not include (stream, river, or lake) | | | | | | Reviewable SCA. | |
| access issues) | Unspecified | Unspecified | Unspecified | | 8 | | Unavailable |
| Comments: | | | | | | | Comments: |

Gwinn Mgt. Unit
Jacob Siler: Examiner



| 4 | Unavailable | 2G: Too wet (sensitive soils, does not include access issues) | 6 | Unspecified | Unspecified | Unspecified | Unspecified |
|----|----------------------------------|--|-----|---|-------------|-------------|--------------------------|
| | Comments: | | | | | | |
| 5 | Unavailable | 5E: Long-Term Retention | 1 | Unspecified | Unspecified | Unspecified | Unspecified |
| | Comments: | | | | | | |
| 7 | Unavailable | 2H: Blocked by physical obstacle (e.g. upland stand in a lowland area) | 8 | 2E: Road needed | Unspecified | Unspecified | Unspecified |
| | | ze across stagnant black spruce ner and wetter as you go to the | | | | | n side along the stream. |
| 8 | Unavailable | 3A: Conservation Values incompatible with harvest at this time | 25 | Unspecified | Unspecified | Unspecified | Unspecified |
| | Comments: Type 1 old growth. | Reviewable SCA. | | | | | |
| 9 | Unavailable | 5D: Unproductive Forest Land | 46 | 2G: Too wet (sensitive soils, does not include access issues) | Unspecified | Unspecified | Unspecified |
| | Comments: Stagnant black spre | uce and tamarack. Very wet sta | nd. | | | | |
| 10 | Unavailable | 5E: Long-Term Retention | 0 | Unspecified | Unspecified | Unspecified | Unspecified |
| | Comments: | | | | | | |
| | | | | | | | |

Gwinn Mgt. Unit

Compartment: 223 Year of Entry: 2026



Jacob Siler: Examiner

| 11 | Unavailable | 5E: Long-Term Retention | 3 | Unspecified | Unspecified | Unspecified | Unspecified |
|----|---|--|--------|---|---|-----------------------------|---------------------|
| | Comments: | | | | | | |
| 12 | Unavailable | 5E: Long-Term Retention | 5 | 2G: Too wet (sensitive soils, does not include access issues) | 3J: Water quality / BMPs (stream, river, or lake) | Unspecified | Unspecified |
| | Comments: | | | | | | |
| 13 | Unavailable | 5E: Long-Term Retention | 2 | Unspecified | Unspecified | Unspecified | Unspecified |
| | Comments: Retention for Chilly | Dog SBW sale. 32-111-16. This | s was | part of stand 14 but not bes | st fits with stand 11. | | |
| 14 | Available | 5C: Delay treatment for age/size class diversity or exceptional site quality | 37 | Unspecified | Unspecified | Unspecified | Unspecified |
| | Comments: I believe it's best to looks healthy. | hold this stand for age/size clas | s dive | ersity. This stand is also acti | ing as a seed source to the | adjacent cut. This stand is | s in good shape and |
| 15 | Unavailable | 2G: Too wet (sensitive soils, does not include access issues) | 0 | 3J: Water quality / BMPs (stream, river, or lake) | Unspecified | Unspecified | Unspecified |
| | Comments: | | | | | | |
| 16 | Unavailable | 5E: Long-Term Retention | 0 | Unspecified | Unspecified | Unspecified | Unspecified |
| | Comments: | | | | | | |
| | | | | | | | |

Gwinn Mgt. Unit
Jacob Siler: Examiner



| 17 | Unavailable | 5E: Long-Term Retention | 1 | Unspecified | Unspecified | Unspecified | Unspecified |
|----|--------------------------------|---|---------|---|--------------------------|-------------|-------------|
| | Comments: | | | | | | |
| 18 | Unavailable | 3J: Water quality / BMPs (stream, river, or lake) | 10 | Unspecified | Unspecified | Unspecified | Unspecified |
| (| Comments: | | | | | | |
| 19 | Available | 5B: Maintain for regeneration purposes | 19 | Unspecified | Unspecified | Unspecified | Unspecified |
| | Comments: We are managing t | he understory and want to keep | o super | canopy pine for wildlife, se | ed source and diversity. | | |
| 20 | Available | 5B: Maintain for regeneration purposes | 10 | Unspecified | Unspecified | Unspecified | Unspecified |
| | Comments: We are managing t | he understory and want to keep | o super | canopy pine for wildlife, se | ed source and diversity. | | |
| 21 | Unavailable | 2G: Too wet (sensitive soils, does not include access issues) | 0 | 3J: Water quality / BMPs (stream, river, or lake) | Unspecified | Unspecified | Unspecified |
| (| Comments: | | | | | | |
| 22 | Unavailable | 2G: Too wet (sensitive soils, does not include access issues) | 0 | 3J: Water quality / BMPs (stream, river, or lake) | Unspecified | Unspecified | Unspecified |
| (| Comments: | | | | | | |
| | | | | | | | |
| | | | | | | | |
| | | | | | | | |

Gwinn Mgt. Unit
Jacob Siler: Examiner



| 23 | Unavailable | 2G: Too wet (sensitive soils, does not include access issues) | 0 | 3J: Water quality / BMPs (stream, river, or lake) | Unspecified | Unspecified | Unspecified |
|----|-------------|---|---|---|-------------|-------------|-------------|
| Co | omments: | | | | | | |
| | | | | | | | |

Mgt. Unit

Compartment: #Type! Year of Entry:



Report 5 - PROPOSED SPECIAL CONSERVATION AREA* (SCA) DETAILS

* This is a partial list of SCAs for this compartment. Not included are those areas identified under other Department initiatives (Natural Rivers, Deer Wintering Areas, etc.). Those will be identified in separate, future map and report products.

| SCA Name | SCA Category | Detail Type | Recommendation | Acres |
|----------|--------------|-------------|----------------|-------|
| | | | | |
| Comments | | | | |
| | | | | |

Gwinn Mgt. Unit Compartment: 223
Year of Entry 2026



Report 6 – EXISTING SPECIAL CONSERVATION AREA DETAILS

* This is a list of SCA's for this compartment along with a 1/4 mile buffer surrounding the compartment. Refer to the Special Conservation Area Map for locations of the below listed Conservation Areas.

| Conservation Area | on Type | Description | ERA = Ecological Reference Area HCVA = High Conservation Value Area SCA = Special Conservation Area |
|-------------------|---------------------------------|---|---|
| SCA | Cold Water Stream | A coldwater stream has temperature and dissolved oxygen cond stocked trout populations and those of other coldwater fish speci to year. Coldwater streams in Michigan typically provide these co of groundwater to their stream flows. Such streams are establish trout resources by Fisheries Order 210. | es (e.g., slimy sculpin) to persist from year anditions due to substantial contributions |
| SCA | Type 1 and Type 2 Old Growth | Old-Growth forest (also termed primary forest, ancient forest, virg forest, or primeval forest) is an area of forest that has few or no sexhibits unique ecological features related to age, composition a are of natural origin. They may be dominated by late successions American beech), or may be a very old example of a stand domin species (i.e. oak, or red pine). | igns of human disturbance and that nd associated structure. Old growth forests al forest species (i.e. sugar maple and |
| SCA | Riparian Area | A transitional area between aquatic and terrestrial ecosystems in influences the aquatic ecosystem and vice-versa. Because of the streams and open water wetlands, riparian areas harbor a high documentities are ecologically and socially significant in their effect as aesthetics, habitat, bank stability, timber production, and their | e unique conditions adjacent to lakes, iversity of plants and wildlife. Riparian cts on water quality and quantity, as well |



| Stand | d Level 4 C | over Type | : | Size De | ensity | Acres | Stand Age E | BA Range | Managed 9 | Site | General Comments |
|-------|---------------------|--------------|--------------|---------|----------|---------|--------------|----------|-------------|------------|---|
| 1 | 6121 - | Tamarack | F | oletimb | er Well | 4.8 | 106 | 81-110 | N/A | | Stand was cut in the winter of 2021 as part of the Chilly Dog SBW sale. |
| | Canopy Species | % Cover | Size Class | DBH | l Age | Sub-Car | nopy Species | Density | Avg. Height | Size | 32-111-10. |
| | Black Spruce | 50 | Pole/Log | 9 | 106 | Ta | marack | Low | Variable | Sapling | |
| | Tamarack | 50 | Pole/Log | 9 | | Blac | k Spruce | Low | Variable | Sapling | |
| 2 | | ack Spruce | | | r Mediur | | 97 | 1-50 | N/A | | This stand is retention for Stand 30 that was cut in the winter of 2021 as part of the Chilly Dog SBW sale. 32-111-16. |
| | Canopy Species | % Cover | Size Class | DBH | l Age | Sub-Car | nopy Species | Density | Avg. Height | Size | |
| | Tamarack | 40 | Pole/Log | 9 | | Та | g Alder | High | 5 - 10 feet | Tall Shrub | |
| | Black Spruce | 60 | Pole/Log | 9 | 97 | Bal | sam Fir | Low | Variable | Sapling | |
| | | | | | | Blac | k Spruce | Low | < 5 feet | Seeding | |
| 4 | 6121 - ⁻ | Tamarack | S | Sawtimb | | 5.2 | 105 | 111-140 | N/A | | Retention for Stand 23. Chilly Dog SBW sale. 32-111-16. |
| | Canopy Species | % Cover | Size Class | DBH | l Age | Sub-Car | nopy Species | Density | Avg. Height | Size | |
| | Tamarack | 75 | Log/Pole | 11 | 105 | Ta | marack | Low | Variable | Sapling | |
| | Black Spruce | 25 | Log/Pole | 10 | | Blac | k Spruce | Low | Variable | Sapling | |
| | | | | | | Та | g Alder | Low | 5 - 10 feet | Tall Shrub | |
| 11 | 6122 - Bl | ack Spruce | ÷ 5 | Sawtimb | er Well | 10.0 | 105 | 51-80 | N/A | | Trace amount of white pine and cherry. North side of stand has higher BA. South side gets quite thin in areas with lots of tag alder. Small |
| | Canopy Species | % Cover | Size Class | DBH | l Age | Sub-Car | nopy Species | Density | Avg. Height | Size | amount of upland on west line with some aspen migrating onto high spot |
| | Balsam Fir | 10 | Pole/Sapling | 5 | | Та | g Alder | Full | Variable | Tall Shrub | from adjacent private cut. |
| | Tamarack | 30 | Log | 13 | | Bal | sam Fir | Medium | Variable | Sapling | |
| | Quaking Aspen | 5 | Pole/Sapling | 6 | | | | ' | | | |
| | Black Spruce | 55 | Log/Pole | 12 | 105 | | | | | | |
| 12 | 6124 - Lowla | and Spruce | -Fir | Sapling | g Well | 5.6 | 36 | 81-110 | N/A | | Stand cut in 1987. Nice lowland regeneration throughout the stand. |
| | Canopy Species | % Cover | Size Class | DBH | l Age | Sub-Car | nopy Species | Density | Avg. Height | Size | Trace cedar, cherry and white pine. |
| | Quaking Aspen | 20 | Pole/Sapling | 5 | | Bal | sam Fir | High | Variable | Sapling | Trade south, orient, and mine pine. |
| | Tamarack | 25 | Sapling/Pole | 4 | | Blac | k Spruce | Low | Variable | Sapling | |
| | Black Spruce | 35 | Pole/Sapling | 5 | 36 | Ta | marack | Low | Variable | Sapling | |
| | Balsam Fir | 20 | Sapling/Pole | 4 | | Та | g Alder | Medium | 5 - 10 feet | Tall Shrub | |
| | | | | l l | | Re | d Maple | Low | Variable | Sapling | |
| 13 | 6220 - A | .lder/willow | | Nonsto | ocked | 6.3 | | | No | | |
| 14 | 622 - Lov | vland Shrub |) | Nonsto | ocked | 19.4 | 0 | | No | | Stand was cut in the winter of 2021 as part of the Chilly Dog SBW sale. 32-111-16Some sparse pull sized spruce, tam and paper birch. One rock with white pine fir. keep monitoring. Retention on north side merged with stand 11 and another patch of retention on south side kept in stand 14. |



| Stand | d Level 4 Co | over Type | | Size De | nsity | Acres | Stand Age B | A Range | Managed S | Site | General Comments |
|-------|-----------------|-------------|--------------|----------|---------|--------|--------------|---------|-------------|------------|---|
| 15 | 4319 - Mixed | Upland Fo | rest Pol | etimber | Medium | 60.7 | 23 | 51-80 | N/A | | Stand was cut in 2001. A mix of balsam fir and red maple have |
| | Canopy Species | % Cover | Size Class | DBH | Age | Sub-Ca | nopy Species | Density | Avg. Height | Size | regenerated back. Scattered large diameter white pine and red pine left as residual. Haul road has filled in with nice red pine and white pine. |
| | Balsam Fir | 10 | Pole/Sapling | 6 | | Re | d Maple | High | Variable | Sapling | (2014) |
| | White Pine | 20 | XLog/Log | 22 | | Pa | oer Birch | Low | Variable | Sapling | A vast majority of the balsam fir is now standing dead. Trace amounts of |
| | Red Pine | 15 | XLog/Log | 22 | 129 | Ва | lsam Fir | Medium | Variable | Sapling | cedar. (2024) |
| | Black Spruce | 2 | Pole/Sapling | 5 | | WI | nite Pine | Low | Variable | Sapling | |
| | Quaking Aspen | 5 | Pole | 5 | | Ta | ng Alder | Low | Variable | Tall Shrub | |
| | Red Maple | 48 | Pole/Sapling | 5 | 23 | R | ed Pine | Low | Variable | Sapling | |
| 16 | 4134 - Aspe | n, Spruce/l | Fir P | oletimb | er Well | 15.4 | 36 | 51-80 | N/A | | Cut in 1987. Nice regeneration throughout. A good mix of conifer and |
| | Canopy Species | % Cover | Size Class | DBH | Age | Sub-Ca | nopy Species | Density | Avg. Height | Size | deciduous within the stand.fir is in rough shape and falling out in many areas. |
| | Red Maple | 15 | Sapling/Pole | 3 | | Ва | lsam Fir | High | Variable | Sapling | diodo. |
| | Quaking Aspen | 65 | Pole/Sapling | 5 | 36 | Quak | ing Aspen | Medium | Variable | Sapling | |
| | Balsam Fir | 20 | Pole/Sapling | 5 | | Re | d Maple | Medium | Variable | Sapling | |
| 17 | 6220 - Al | lder/willow | | Nonsto | cked | 54.0 | | | No | | Scattered large tamarack scattered on the west side of this stand. |
| 18 | 6121 - T | amarack | S | apling N | ledium | 29.9 | 17 | mmature | N/A | | Cut in 2006. Tamarack and black spruce regeneration is poking through |
| | Canopy Species | % Cover | Size Class | DBH | Age | Sub-Ca | nopy Species | Density | Avg. Height | Size | the snow but hard to see if there is smaller regeneration. Overall it looks like stand is forested. Tag alder is pretty thick. A few remnant pole sized |
| | Quaking Aspen | 15 | Sapling | 3 | | Ta | ng Alder | High | < 5 feet | Tall Shrub | black spruce and tamarack scattered throughout the stand. Northeast |
| | Black Spruce | 20 | Sapling | 2 | | | | , | | | corner of the stand has filled in with poorer quality quaking aspen. Trace |
| | Tamarack | 65 | Sapling | 1 | 17 | | | | | | amount of white birch and white pine. |
| 19 | 6220 - Al | lder/willow | | Nonsto | cked | 9.7 | | | No | | |
| 20 | 6121 - T | Tamarack | S | awtimbe | r Poor | 8.4 | 95 | 1-50 | N/A | | Mixed stand of black spruce and tamarack. Stand was left as a buffer |
| | Canopy Species | % Cover | Size Class | DBH | Age | Sub-Ca | nopy Species | Density | Avg. Height | Size | along west branch creek.Trace amount of jack pin, white pine and red pine. Stand is falling apart. |
| | Black Spruce | 49 | Log/Pole | 10 | 95 | | marack | Low | Variable | Sapling | pino. Cana lo falling apart. |
| | Tamarack | 50 | Log/Pole | 13 | 95 | Blac | k Spruce | Low | Variable | Sapling | |
| | Paper Birch | 1 | Pole/Log | 8 | | Ва | Isam Fir | Low | Variable | Sapling | |
| | | | | | | Ta | ng Alder | High | Variable | Tall Shrub | |
| 21 | 4139 - Aspen, N | | | | Medium | | 37 | 1-50 | N/A | | Mixed stand of conifer, aspen and red maple. Stand has good stocking of decent quality. (2014) |
| | | | Size Class | | Age | | nopy Species | Density | Avg. Height | Size | Most of the balsam has died and is now standing dead. Balsam was once |
| | White Spruce | 5 | Pole | 5 | | | d Maple | Medium | Variable | | a major component of this stand. |
| | Red Pine | 2 | Log/Pole | 11 | | | te Spruce | Low | Variable | Sapling | |
| | Quaking Aspen | 48 | Pole/Sapling | 5 | 37 | | Isam Fir | Low | Variable | Sapling | |
| | Balsam Fir | 5 | Pole/Sapling | 6 | | WI | nite Pine | Trace | Variable | Sapling | |
| | White Pine | 5 | Log | 17 | | | | | | | |
| | Red Maple | 35 | Pole/Sapling | 5 | | | | | | | |



| Stand | d Level 4 C | over Type | | Size D | ensity | Acres | Stand Age B | A Range | Managed S | Site | General Comments |
|-------|----------------|-----------------------------------|--------------|---------|------------|---------------------------------------|-------------|-----------|---|------------|--|
| 22 | 429 - Mixed l | Upland Cor | nifers F | Poletim | oer Well | 35.8 | 37 | 51-80 | N/A | | Stand of mixed species of decent quality. Some areas of high ground, some low ground. Aspen is poorer quality. Budworm damage on balsam |
| | Canopy Species | % Cover | Size Class | DBI | H Age | Sub-Can | opy Species | Density | Avg. Height | Size | fir. Most of the young white pine has been damaged by weevil. Trace |
| | Jack Pine | 7 | Pole | 7 | | Bals | sam Fir | High | Variable | Sapling | amount of large red maple and red pine. |
| | White Pine | 1 | XLog/Log | 18 | | Tar | marack | Low | Variable | Sapling | |
| | White Pine | 4 | Pole | 6 | | Black | Spruce | Medium | Variable | Sapling | |
| | Black Spruce | 25 | Pole/Sapling | 6 | | Whi | te Pine | Low | Variable | Sapling | |
| | Balsam Fir | 15 | Pole | 7 | | Tag | g Alder | Medium | Variable | Tall Shrub | |
| | Quaking Aspen | 33 | Pole | 7 | 37 | Re | d Pine | Trace | Variable | Sapling | |
| | Tamarack | 15 | Pole | 7 | | Quaki | ng Aspen | Low | Variable | Sapling | |
| 23 | 330 - Low- | Density Tre | ees | Nonst | ocked _ | 32.5 | I | mmature (| 6128 - Lowland (Mixed Deci | , | Stand was cut in the winter of 2021 as part of the Chilly Dog SBW sale. 32-111-16. Trace amount of large red and white pine |
| | | | | | | Sub-Can | opy Species | Density | Avg. Height | Size | |
| | | | | | | Tar | narack | Low | >20 feet | Pole | |
| | | | | | | | marack | Low | < 5 feet | Seeding | |
| | | | | | | Black | Spruce | Low | < 5 feet | Seeding | |
| | | | | | | Black | Spruce | Low | >20 feet | Pole | |
| | | | | | | Whi | te Pine | Trace | < 5 feet | Seeding | |
| 24 | 4130 | 4130 - Aspen Poletimber Medium 11 | | n 11.3 | 44 | 51-80 | N/A | | Cut with the "Island Sale", from compartment 222, completed in 1980. This a small poor site on a rock. Some older trees present on the edges | | |
| | Canopy Species | % Cover | Size Class | DBI | H Age | Sub-Can | opy Species | Density | Avg. Height | Size | as it drops off to the swamp. This was once primarily a balsam fir stand |
| | Paper Birch | 5 | Pole | 8 | | Quaki | ng Aspen | Low | Variable | Sapling | but the balsam got hit with budworm and now is almost all standing dea |
| | Quaking Aspen | 60 | Pole | 7 | 44 | Hazelı | nut (Spp.) | Low | Variable | Tall Shrub | Trace amount of white pine and yellow birch. |
| | Balsam Fir | 10 | Pole | 7 | | Red | l Maple | Low | Variable | Sapling | |
| | Black Spruce | 5 | Pole | 7 | | Bals | sam Fir | Medium | Variable | Sapling | |
| | Red Maple | 18 | Log/Pole | 10 | 91 | | | | | | |
| | White Spruce | 2 | Pole | 7 | | | | | | | |
| 25 | 6122 - Bl | lack Spruce | e F | | oer Well | 36.7 | 96 | 111-140 | N/A | | Healthy stand with little blowdown. This stand is acting as a good seed source for adjacent stand. |
| | Canopy Species | | Size Class | | H Age | | opy Species | Density | Avg. Height | Size | Source for adjacent stand. |
| | Black Spruce | 80 | Pole | 7 | 96 | | Spruce | Low | Variable | Sapling | |
| | Tamarack | 20 | Log/Pole | 10 | | ` | g Alder | Low | Variable | Tall Shruk | |
| | | | | | | · · · · · · · · · · · · · · · · · · · | gan Holly | Medium | Variable | Tall Shrub | |
| | | | | | | Tar | narack | Low | Variable | Sapling | |
| 26 | 6122 - Bl | lack Spruce | e F | | er Poor | 36.0 | 93 | 1-50 | N/A | | Stand of stagnant tamarack, trees are stunted and small. Thick tag alder within the understory. |
| | Canopy Species | % Cover | Size Class | | H Age | Sub-Can | opy Species | Density | Avg. Height | Size | within the dilucistory. |
| | Black Spruce | 75 | Pole | 7 | 93 | Tag | g Alder | Full | Variable | Tall Shrub | |
| | Paper Birch | 5 | Pole | 6 | | Bals | sam Fir | Low | Variable | Sapling | |
| | Tamarack | 20 | Pole | 8 | | | | | | | |



| Stand | d Level 4 C | Size Density Poletimber Medium | | Acres | Acres Stand Age BA Range | | Managed S | Site | General Comments Stand of lower density tamarack. A high water table exists. Thick tag alder underneath. | | |
|-------|--------------------------------------|---------------------------------|--------------------|------------|--------------------------|--------------------|-----------------------------------|-------------|---|--|--|
| 27 | 6121 - | | | n 15.5 | 82 | 1-50 | N/A | | | | |
| | Canopy Species | % Cover | Size Class | DBH | Age | Sub-Ca | anopy Species | Density | Avg. Height | Size | alder underneam. |
| | Tamarack | 95 | Pole | 7 | 82 | Ta | amarack | Medium | Variable | Sapling | |
| | Black Spruce | 5 | Pole | 6 | | T | ag Alder | Full | Variable | Tall Shrub | |
| 28 | 42200 - Nati | | | | | 1-50 | | | Stand was cut in the winter of 2021 as part of the Chilly Dog SBW sale. 32-111-16 | | |
| | | | DBH | | | nopy Species | Density | Avg. Height | Size | Stand is on higher ground and should regenerate back to a mix of | |
| | White Pine | 75 | XLog/Log | 20 | 120 | | hite Pine | Trace | < 5 feet | Seeding | species. Scattered large diameter white pine exist throughout the stand. |
| | Red Pine | 25 | XLog/Log | 20 | | | gar Maple | Trace | Variable | Sapling | |
| | | | | | | | led Pine | Trace | < 5 feet | Seeding | |
| | | | | | | Re | ed Maple | High | Variable | Sapling | |
| | | | | | | Ва | alsam Fir | High | Variable | Sapling | |
| 29 | 9 4134 - Aspen, Spruce/Fir Poletimbe | | | | | 10.0 47 | | 51-80 | N/A | | Cut with the "Island Sale", from compartment 222, completed in 1980. This stand is much like stand 24 to the west. Stand is on a rock, got hi |
| | Canopy Species | % Cover | Size Class | DBH | Age | Sub-Ca | anopy Species | Density | Avg. Height | Size | budworm, and has lots of dead standing trees. Trace red pine and paper |
| | Balsam Fir | 10 | Pole/Sapling | 5 | | Ba | alsam Fir | Medium | Variable | Sapling | birch. |
| | Black Spruce | 10 | Pole | 6 | | Re | ed Maple | Medium | Variable | Sapling | |
| | Red Pine | 2 | Log/Pole | 11 | | | | | | | |
| | White Pine | 2 | Pole | 8 | | | | | | | |
| | Red Maple | 31 | Pole/Log | 8 | | | | | | | |
| | Quaking Aspen | 45 | Pole | 7 | 47 | | | | | | |
| 30 | 42210 - Na | ine S | Sawtimber Poor | | 22.8 120 | | 1-50 | -50 N/A | | Stand was cut in the winter of 2021 as part of the Chilly Dog SBW sale. | |
| | Canopy Species % Cover | | Size Class DBH Age | | Age | Sub-Canopy Species | | Density | Avg. Height | Size | 32-111-16 Stand is on higher ground and should regenerate back to a mix of |
| | White Pine | 40 | XLog/Log | 22 | | Re | Red Maple I | High | 5 - 10 feet | 10 feet Sapling species. Scattered large diamet | species. Scattered large diameter white pine exist throughout the stand. |
| | Red Pine | 60 | XLog/Log | 22 | 120 | Black Spruce | | Trace | < 5 feet | Seeding | Heavily browsed. |
| , | | | | Balsam Fir | | Medium | Variable | Sapling | | | |
| | | | Tag Alder | | Low | 5 - 10 feet | Tall Shrub | | | | |
| 31 | 6220 - A | lder/willow | | Nonsto | cked | 282.0 | | | No | | Some areas have scattered mature tamarack within this stand. |
| 32 | 42210 - Na | ine S | | | 3.2 | 3.2 95 | | 51-80 N/A | | Stand consists of a small rock island with log sized white pine and red pine. This stand is patchy with a quite variable BA. | |
| | Canopy Species | % Cover | Size Class | DBH | Age | Sub-Ca | anopy Species | Density | Avg. Height | Size | pino. This stand is patenty with a quite variable DA. |
| | Paper Birch | 2 | Log | 10 | | Ва | alsam Fir Medium Variable Sapling | | | | |
| | White Spruce | 5 | Log | 12 | | Qua | king Aspen | Low | Variable | Sapling | |
| | Black Spruce | 10 | Pole | 9 | | Re | ed Maple | Medium | Variable | Sapling | |
| | Red Pine | 68 | Log | 16 | 95 | Ва | alsam Fir | Low | >20 feet | Pole | |
| | White Pine | 15 | XLog/Log | 18 | | | | | | | |



| Stand | d Level 4 C | | Size Density | | Acres Stand Age BA Range | | | Site | General Comments | | | |
|-------|-------------------------------------|----------------|-----------------|----------------|--------------------------|--------------|---------|--|------------------|--|--|--|
| 33 | 4130 - Aspen | | Poletimber Poor | | 5.4 | 44 | 1-50 | N/A | | Cut with the "Island Sale", from compartment 222, completed in 1980. | | |
| | Canopy Species | % Cover | Size Class | DBH Age | Sub-Can | nopy Species | Density | Avg. Height | Size | Stand has lots of standing dead balsam. It's essentially a rock with son 3-4 stick aspen and a low spot on the north end. | | |
| | Quaking Aspen | 70 | Pole | 6 44 | Black | k Spruce | Low | Variable | Sapling | | | |
| | Paper Birch | 5 | Log/Pole | 12 | Bals | sam Fir | Medium | Variable | Sapling | | | |
| | White Spruce | 1 | Pole | 8 | | | | | | | | |
| | White Pine | 2 | Log/XLog | 22 | | | | | | | | |
| | Red Pine | 2 | XLog/Log | 22 | | | | | | | | |
| | Black Spruce | 10 | Pole | 18 | | | | | | | | |
| | Red Maple | 10 | Pole/Sap/Log | 7 | | | | | | | | |
| 34 | 4191 - Mixed Upl C | Sawtimber Well | 21.0 | 103 | 81-110 | N/A | | Birch and balsam falling out. Trace amount of cedar. Large super canopy white pine, 120+ years old, present. This is transitioning into an uneven- | | | | |
| | Canopy Species | % Cover | Size Class | DBH Age | Sub-Can | opy Species | Density | Avg. Height | Size | aged stand as birch and balsam fall out and are replaced. | | |
| | Balsam Fir | 5 | Pole | 6 | Red | d Maple | Low | Variable | Sapling | | | |
| | Red Maple | 41 | Pole/Log | 9 103 | Bals | sam Fir | High | Variable | Sapling | | | |
| | Paper Birch | 25 | Log/Pole | 13 | Taç | g Alder | Trace | 5 - 10 feet | Tall Shrub | | | |
| | Black Spruce | 2 | Pole | 9 | Whi | ite Pine | Low | Variable | Sapling | | | |
| | White Pine | 25 | XLog/Log | 22 | | | | | | - | | |
| | White Spruce | 2 | Log | 14 | | | | | | | | |
| 35 | 6122 - Black Spruce | | | Sawtimber Well | 8.0 | 97 | 81-110 | N/A | | Variable BA with blowdown pockets throughout. Trace amount of birch. ¬ Stand gets thinner to the north. Stream on south side. 100 percent | | |
| | Canopy Species | % Cover | Size Class | DBH Age | Sub-Can | opy Species | Density | Avg. Height | Size | canopy closure on south side and 50 percent on north side. | | |
| | Black Spruce | 70 | Log/Pole | 10 97 | Tar | marack | Low | Variable | Sapling | Unfortunately, much of the good quality stuff is within stream buffer. | | |
| | Tamarack | 30 | Log/Pole | 12 | Tag | g Alder | High | Variable | Tall Shrub | | | |
| | | | | | Black | k Spruce | Low | Variable | Sapling | | | |
| | | | | | Bals | sam Fir | Low | Variable | Sapling | | | |
| 36 | 429 - Mixed Upland Conifers Sawtimb | | | | 25.4 | 120 | 81-110 | N/A | | Large super canopy white pine and red pine with a sparse understory of | | |
| | Canopy Species | % Cover | Size Class | DBH Age | Sub-Can | opy Species | Density | Avg. Height | Size | red maple and paper birch. Paper birch is falling out. Lots of standing dead balsam fir. Super canopy white pine large as 29 inches and | | |
| | White Pine | 38 | XLog/Log | 22 120 | Bals | sam Fir | Medium | Variable | Sapling | probably a bit older. This is transitioning into an uneven-aged stand as | | |
| | Paper Birch | 20 | Log/Pole | 12 | Red | d Maple | Low | Variable | Sapling | birch and balsam fall out and are replaced. | | |
| | White Spruce | 2 | Log/XLog | 14 | | | | | | - | | |
| | Red Pine | 20 | XLog/Log | 20 | | | | | | | | |
| | Red Maple | 20 | Pole | 8 | | | | | | | | |
| | | | | | | | | | | | | |